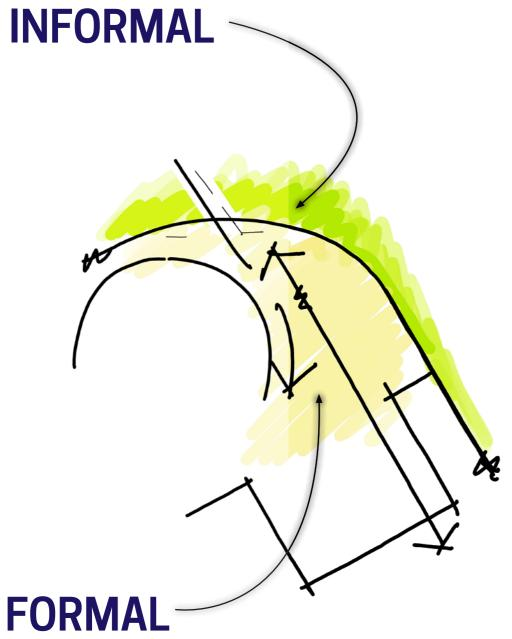
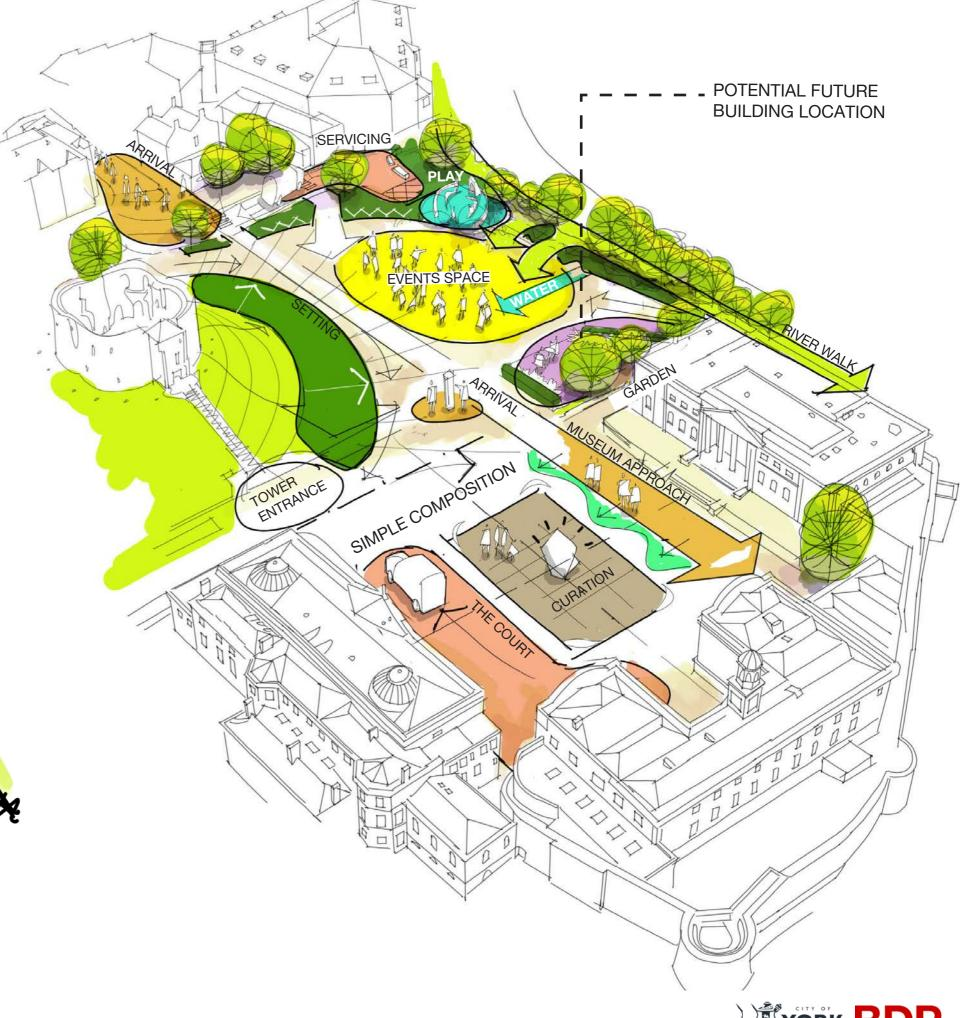


Version	Date Issued
DRAFT (V6)	19th MAY 2021



USES DESCRIBED THROUGH THE OPEN BRIEF







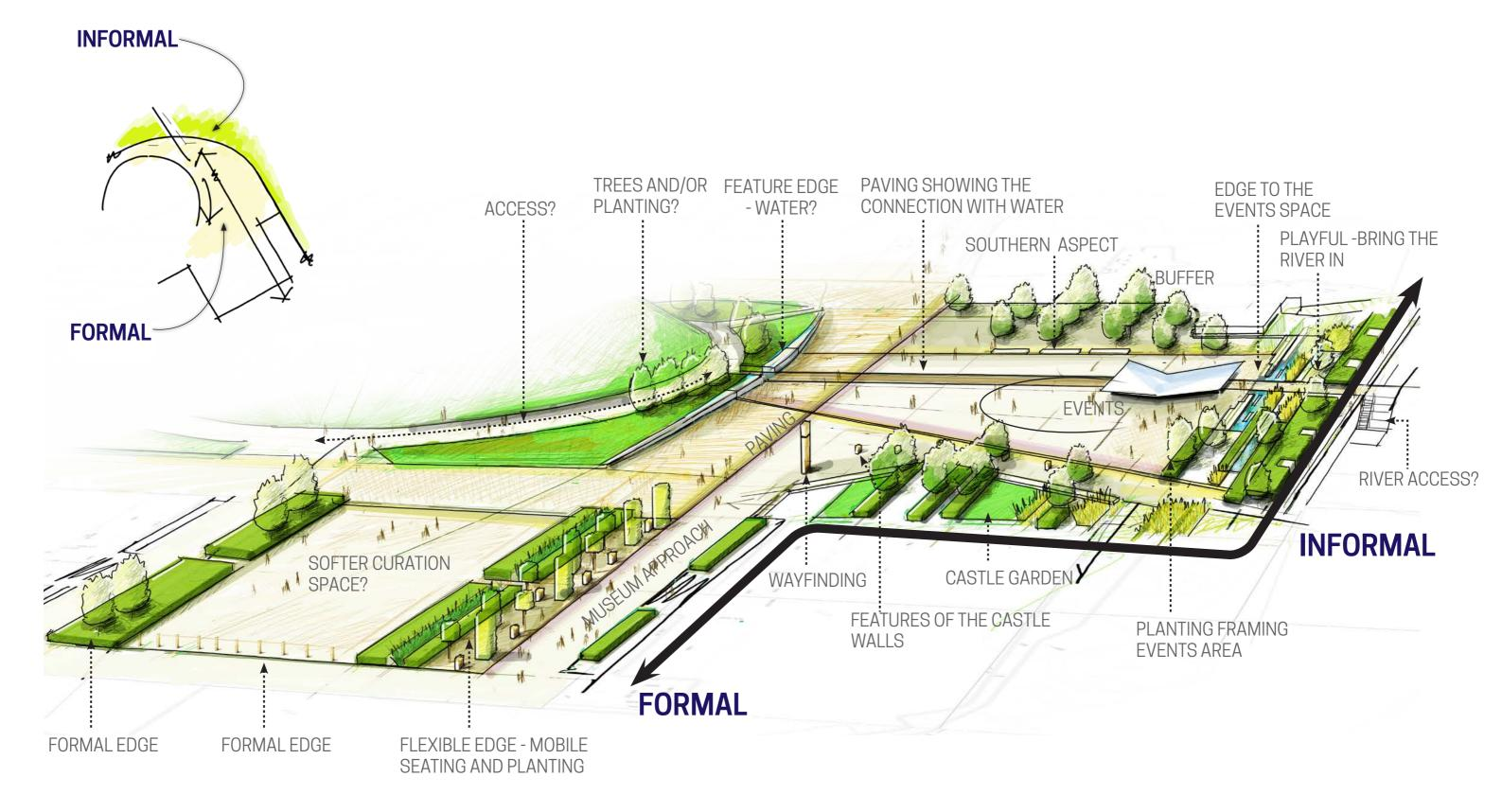
STRUCTURE









STRUCTURE







THE TOWER





STONE EDGE AND PLANTING








WATER FOR ART AND SYMOBLISUM

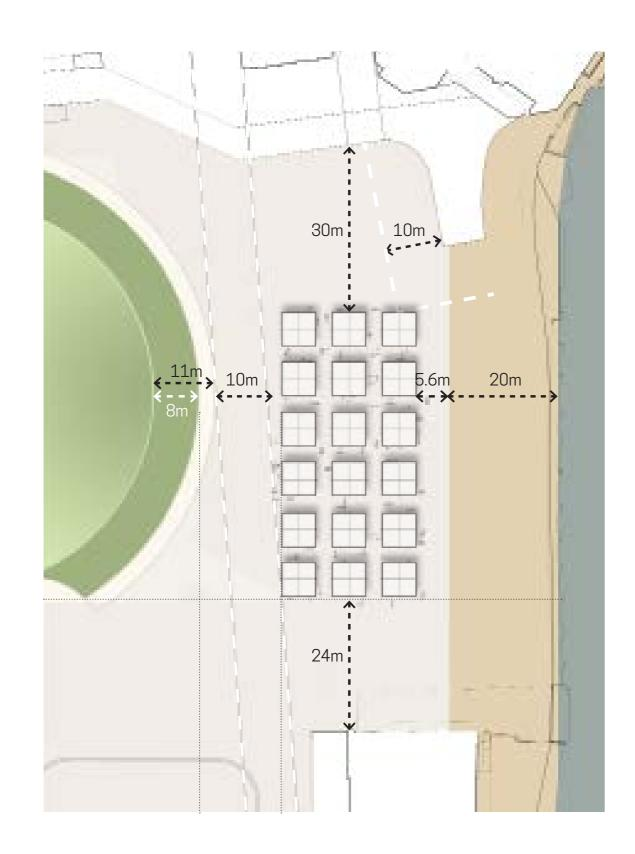


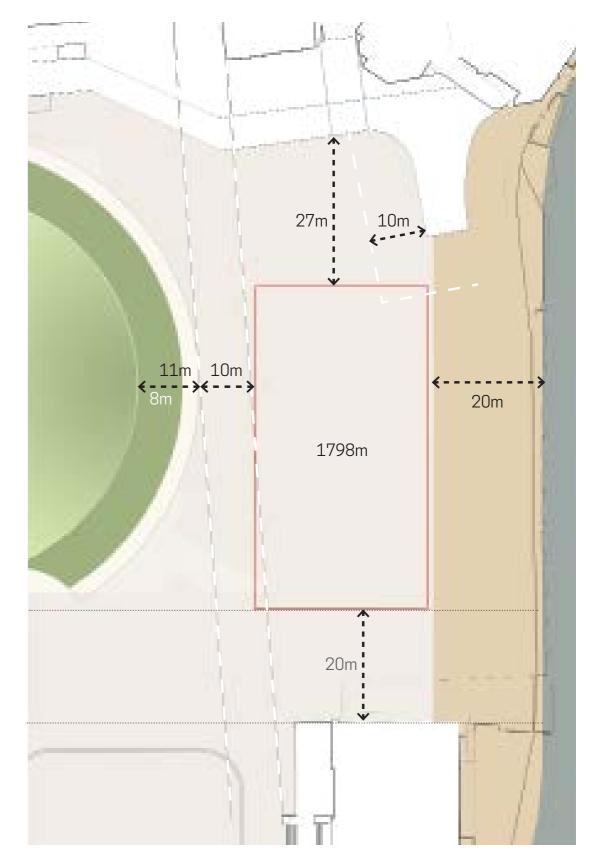






EVENTS SPACE







RIVER EDGE








RIVER EDGE



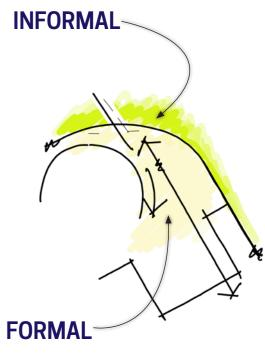












Spaces towards the Tower

Spaces along River Edge

PLANTING



RIVER EDGE











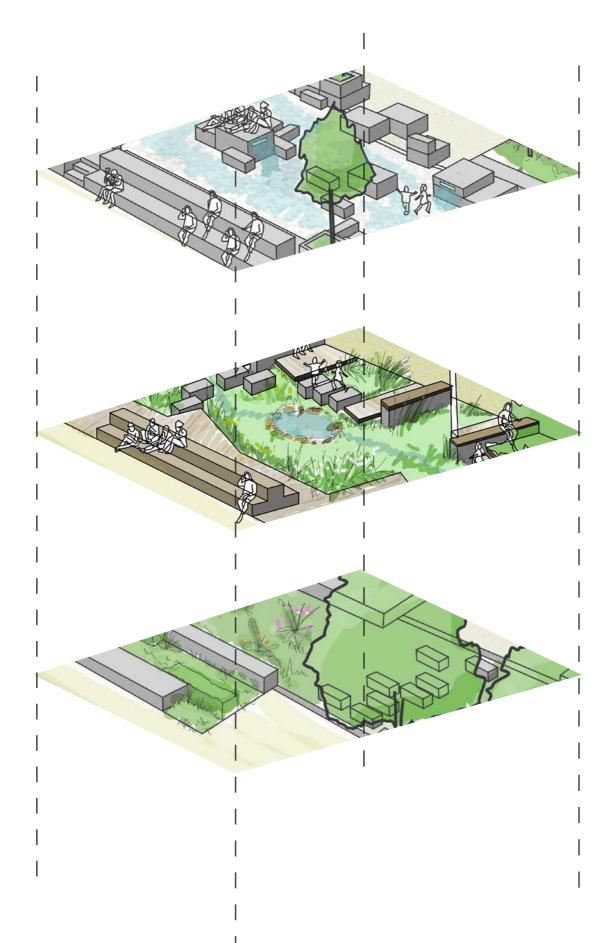








RIVER EDGE COMPONENTS














RIVER EDGE & PLAY







RIVER WALK





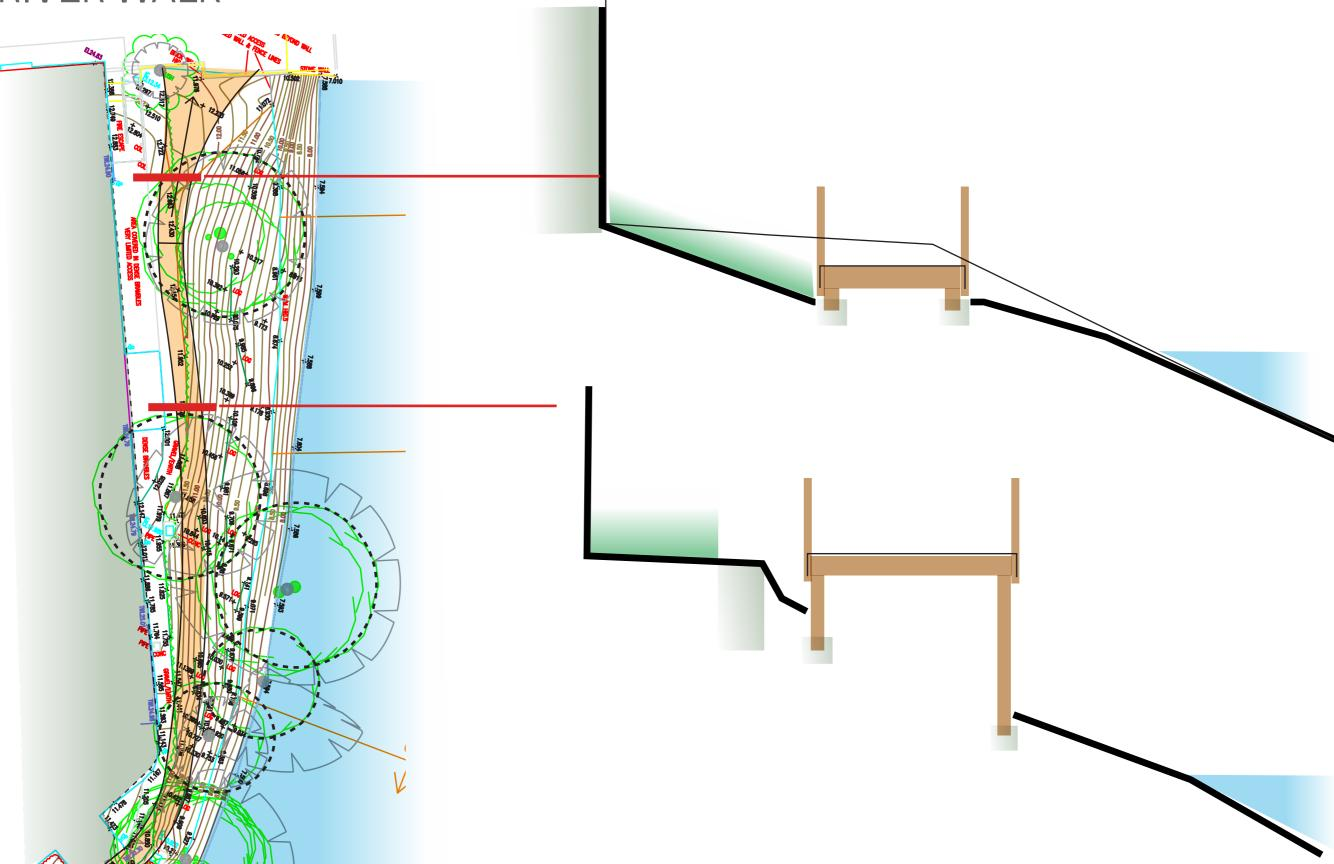




1.8m wide pedestrian pathway - Plan View



RIVER WALK






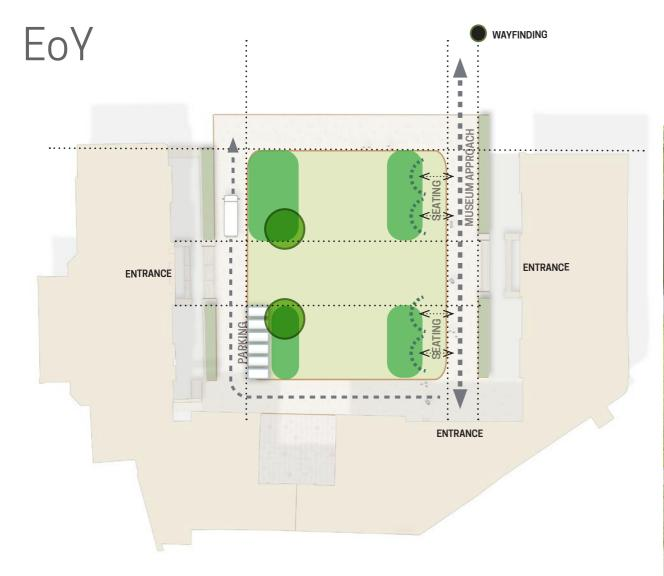




EoY





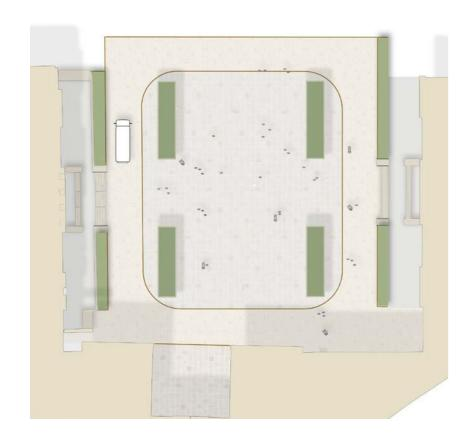




Existing



EoY







Paved

Planted



EoY



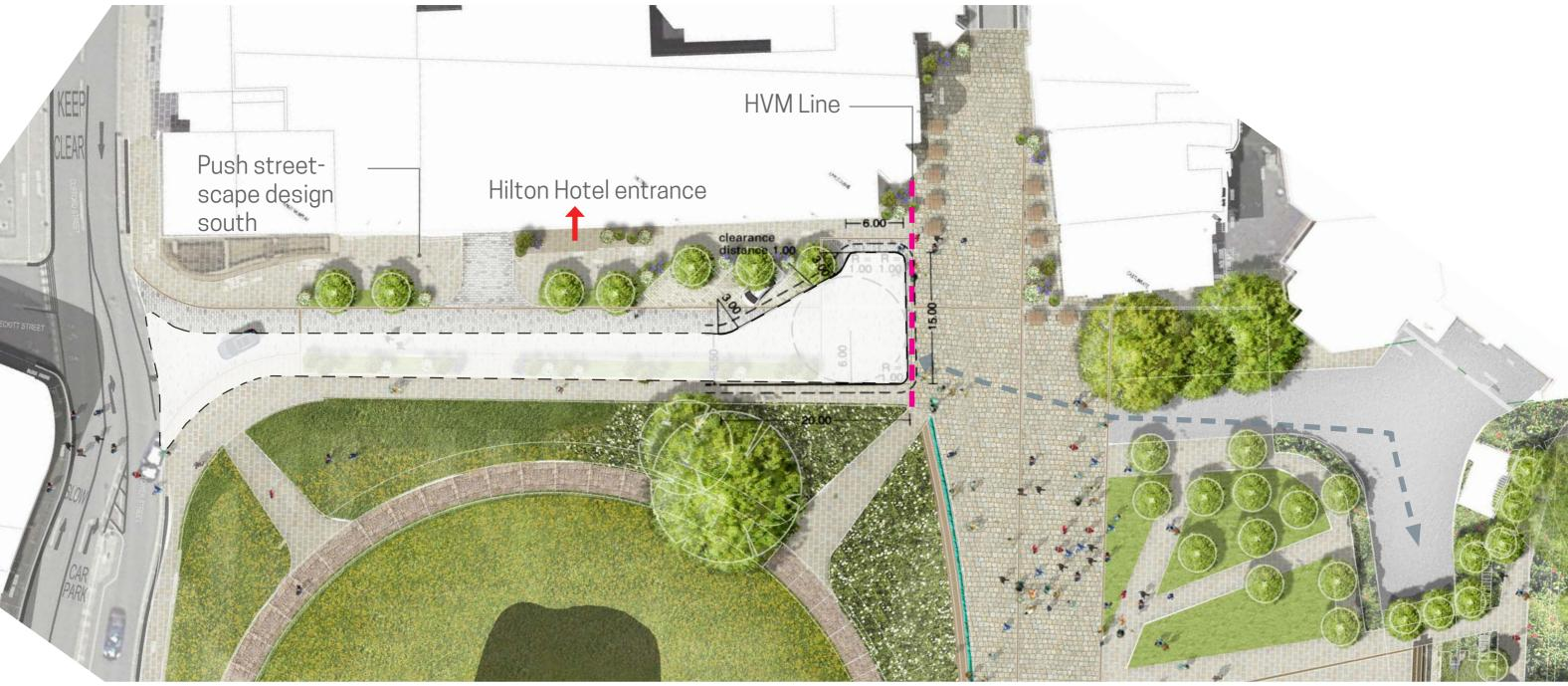
Tower Street

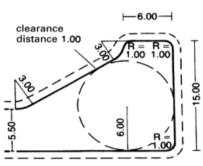


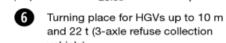





Vehicle turning head - HGV up to 10m length











Version	Date Issued
DRAFT (V6)	19th May 2021

